This document contains information about street improvement works in Southwark. If you require help with translation or other formats such as audio or large print, please visit the address below

Chinese

这篇文件包含关于在 Southwark 的街道进行信息。 如果您需要一份关于您自己的语言的翻译文本或 另外形式的出版例如录音带或大字本,请查看下 面的地址。

Bengali

এই ডকুমেন্টটি সাউথওয়ার্কে রাস্তা উন্নতির সম্বন্ধে তথ্য ধারণ করে। যদি আগনি অন্যান্য অনুবাদ অথবা অন্যান্য বিন্যাস যেমন অডিও অখবা বড লেখা প্রিন্টের সঙ্গে প্রয়োজন বোধ, দয়া করে নিচে সম্বোধন করা ঠিকানায় পরিদর্শন করুন।

Arabic

تتوفر هذه الوثيقة على معلومات حول تحسين شكل الطرقات في سادك وإذا كنت بحاجة للمساعدة بخصوص

الترجمة أو أي تتسيقات مثل نسخة صوتية أو طباعة بأحرف أكبر فالمرجو الاتصال بالعنوان المذكور أدناه

French

Ce document contient des informations concernant des améliorations dans les rues de Southwark. Si vous avez besoin d'aide avec la traduction ou autre formats tel que audio ou en gros caractères, s'il vous plait visitez l'adresse cidessous.

Somali

Dokumiintigaan wuxuu ka hadlayaa macluumaad ku saabsan horumarinta waddooyinka Southwark. Haddii aad u baahan tahay in lagaa caawiyo in laguu tarjumo ama haddii aad u baahatid qaabab kale sida cajalad ahaan ama nuqul ballaaran, fadlan booqo cinwaanka hoos ku qoran.jumoa di

To complete online follow link https://consultations.southwark.gov.uk/ For more information contact: Clement A-Frempong on 020 7525 2305 or e-mail:streetcare@southwark.gov.uk Return by 23 October 2015

Open Day event 07 October 2015 Come and talk to officers and see more plans Venue - Michael Faraday School Portland Street London SE17 2HR Time - 17:30-20:00

FREEPOST SE1919/14

SE1P 5LX rondon Clement Agyei - Frempong Public Realm Projects: Quietway 7 (1) Environment and Leisure Department LONDON BOROUGH OF SOUTHWARK

> FREEPOST SE1919/14 BUSINESS REPLY SERVICE

REQUIRED **AMATS** ON

Fold Here

Please fold the completed questionnaire as indicated by the dotted line, using the self adhesive strip and return to the address above. There is no need to use a stamp.

thwart



Spanish

Este documento contiene información sobre el mejoramiento de las calles en Southwark. Si desea ayuda con la traducción u otros requiere otros formatos como audio o letra mas grande, por favor visite la dirección que se indica.

Turkish

Bu belge Southwark'taki sokak düzenlemeleri hakkında bilgi içermektedir. Tercüme veya seslendirme konusunda yardım almak, ya da bu yazının büyük harflerle yazılmış biçimini elde etmek için lütfen aşağıdaki adresi ziyaret ediniz.

Vietnamese

Tài liệu này chứa thông tin về việc cải tiến đường phố ở Southwark. Nếu bạn cần giúp đỡ về dịch thuật hoặc các định dạng khác như âm thanh hay in chữ lớn, xin vui lòng truy cập vào địa chỉ dưới đây.


One Stop Shops

Walworth 376 Walworth Road SE17 2NG

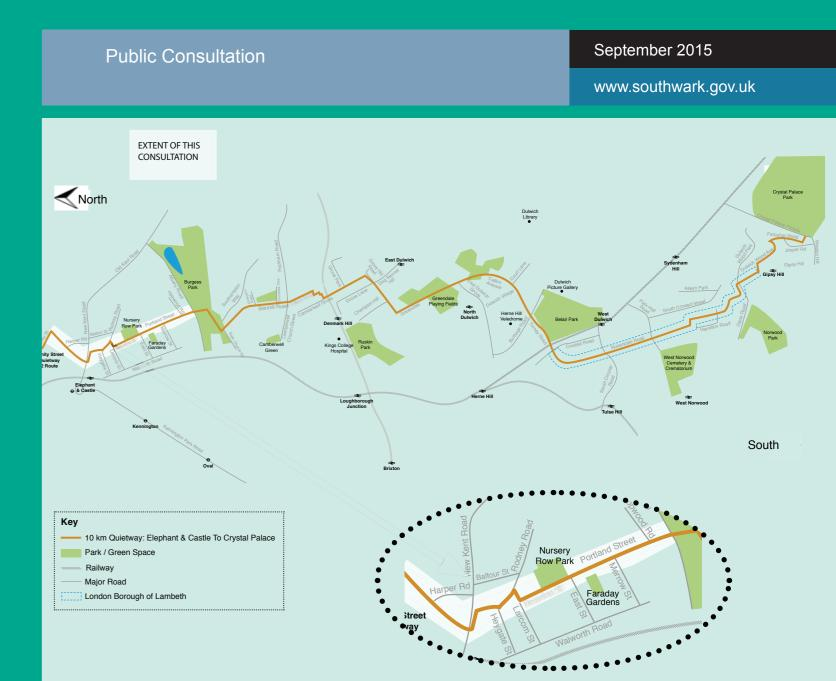
Bermondsey 11 Market Place 'The Blue' Southwark Park Road SE16 3UQ

Peckham 122 Peckham Hill Street Ground floor London SE15 5JR

Customer Centre Telephone 020 7525 5000



Elephant & Castle to Crystal Palace Quietway (QW7) Falmouth Road to Albany Road

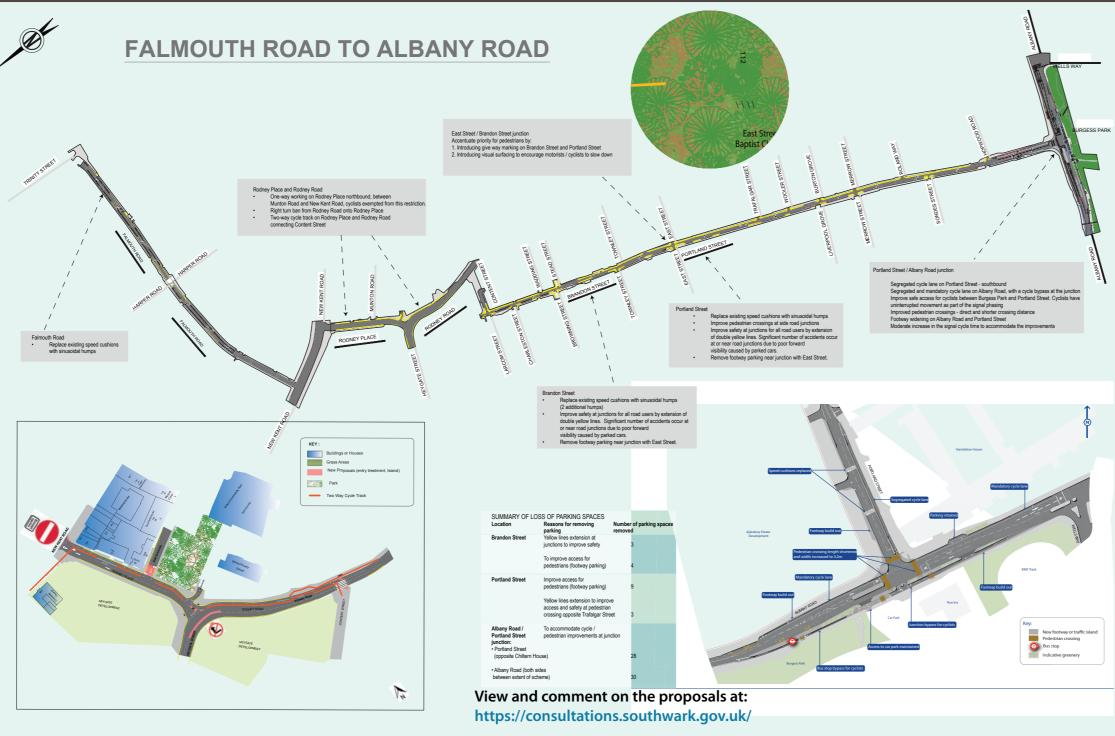


How would the proposals benefit all road users?

- 1. Encourage speed reduction with more effective traffic calming features
- 2. One-way working northbound on Rodney Place, between New Kent Road and Munton Place (cyclists exempted)
- 3. Discourage rat-running to / from New Kent Road by banning right turn from Rodney Road into Rodney Place
- 4. Two-way segregated cycle lane via Rodney Place and Rodney Road into Content Street (until Heygate regeneration is completed)
- 5. Improve safety at junctions along Brandon Street and Portland Street by extending double yellow lines. Significant number of accidents occur at or near road junctions due to poor forward visibility caused by parked cars.
- 6. Remove footway parking to improve access for pedestrians:
 - Brandon Street, near junction with East Street (3 parking spaces)
 - Portland Street, south of East Street (9 parking spaces)
- 7. Accentuate pedestrian priority and improve the public realm at East Street market, junctions with Portland Street and Brandon Street :
 - Introduce give way markings on Brandon Street and Portland Street
 - Introduce visual surfacing to encourage motorists to slow down
- Portland Street
 - Improve pedestrian crossing at side roads with drop kerbs e.g. Sondes Street and Merrow Street
- 9. Portland Street / Albany Road junction :
 - Wider footway
 - Direct / shorter pedestrian crossings
 - Segregated cycle lane from Portland Street into Burgess Park, across Albany Road
 - New segregated cycle lane across the above junction
 - Improve cycle safety with a signal phase for cyclists at the junction
 - Moderate increase in the signal cycle time to accommodate improvements
 - Parking lost on both Portland Street and Albany Road to accommodate dedicated cycle facilities

See plan for parking spaces lost.

View and comment on the proposals at https://consultations.southwark.gov.uk/



What happen next?

We need to hear your views by 23 October 2015. The Borough Bankside and Walworth Community Council will consider the results of this public consultation at its 21 November meeting. We will carefully consider all your comments and make necessary modifications for the benefit of all road users.

Following this a formal decision on the scheme will be taken by the Cabinet Member for Environment and the Public Realm before the end of 2015.

Further information on meeting agendas can be found at our website, under Council and Democracy www.southwark.gov.uk/

Open Day event 07 October 2015 Come and talk to officers and see more plans Venue - Michael Faraday School Portland Street London SE17 2HR Time - 17:30-20:00

Have your say

Please complete the survey online at https://consultations.southwark.gov.uk/ OR complete the hard copy guestionnaire below and return to us by 23 October 2015

Q1	Please state your name	
Q2	Diaggo provido vour addrogo	
QZ	Please provide your address	
Q3	Postcode	

		Yes	No
Q1	Generally do you support the proposal?		
Q2	Do you support double yellow line extension at junctions to improve safety for all road users?		
Q3	Do you support the removal of footway parking on Brandon Street and Portland Street, near junctions with East Street, to improve access for pedestrians?		
Q4	Do you support proposed 2-way cycle lane on Rodney Place and Rodney Road into Content Street?		
Q5	Do you support northbound one-way working on Rodney Place, between New Kent Road and Munton Place, cyclists exempted?		
Q6	Do you support right turn ban from Rodney Road into Rodney Place to discourage rat-running to / from New Kent Road?		
Q7	Do you support proposal at Albany Road / Portland Street junction?		

Please write any comments you may have on the proposals in the box below